







Potential Regional Adaptation/Resilience Opportunity Areas

Information Packet for WestCOG and Chief Elected Officials

Thank you for following progress of Phase II of the Resilient Connecticut planning process. We have enjoyed presenting Resilient Connecticut to you at the monthly WestCOG meetings of fall 2020 and winter 2021. Now that spring has arrived, we are pleased to present another project milestone.

- The information sheets following this page include the following:
 - ✓ The "Terms to Understand" page provides a list of terms and their meanings on the left side, and a list of project resources with hyperlinks on the right side.
 - ✓ Each potential regional adaptation/resilience opportunity area identified in the WestCOG region is described on an individual page. Regional adaptation/resilience opportunity areas are the geographic locations that our team has identified based on overlays of flood vulnerability, heat vulnerability, social vulnerability, zones of shared risk, and regional assets and infrastructure.
- Here are some helpful hints when reviewing information sheets:
 - ✓ The numbers associated with the flood, heat, and social vulnerabilities are <u>relative</u> scores between zero and one. This means that a score of "0.9" in one opportunity area demonstrates higher vulnerability than a score of "0.5" in a nearby opportunity area.
 - ✓ The ID numbers for the zones of shared risk include a four-digit watershed identification number developed by the State. For example, "7300" is the Norwalk River watershed.
 - ✓ The "areas of planned development" have been gathered from community plans, but the names that we selected for these information sheets are a work in progress. We plan to revise these as needed.
- Next Steps
 - ✓ Please register for the Resilient Connecticut workshop scheduled for WestCOG on May 26, 2021 at 1 PM. We plan to discuss these potential regional adaptation/resilience opportunity areas.

Potential Regional Adaptation/Resilience Opportunity Areas

Terms to Understand

Considerations	Definition
Flood Vulnerability	A contributor to climate risk associated with flooding, this is a combination of flood exposure, flood sensitivity, and flood adaptive capacity.
Heat Vulnerability	A contributor to climate risk associated with heat, this is a combination of heat exposure, heat sensitivity, and heat adaptive capacity.
Social Vulnerability	Factors such as poverty and lack of access to transportation that may weaken a community's ability to prevent losses during a disaster.
Zone of Shared Risk	Areas that face common challenges already, or caused by climate change, and therefore risks are shared among or between groups of people that may have different perspectives and priorities for resilience.
Regional Infrastructure	Infrastructure that serves more than one community; or is important to a region.
Area of Planned Development Present	Areas identified in POCDs and RPOCDs for a variety of development and redevelopment.
Federal Opportunity Zone	Opportunity Zones provide tax benefits to people and companies with the goal of investing in urban areas.
Transit-Oriented Development Area	Supports creation of compact, pedestrian-oriented, mixed-use communities centered around train or transit systems.









Resources

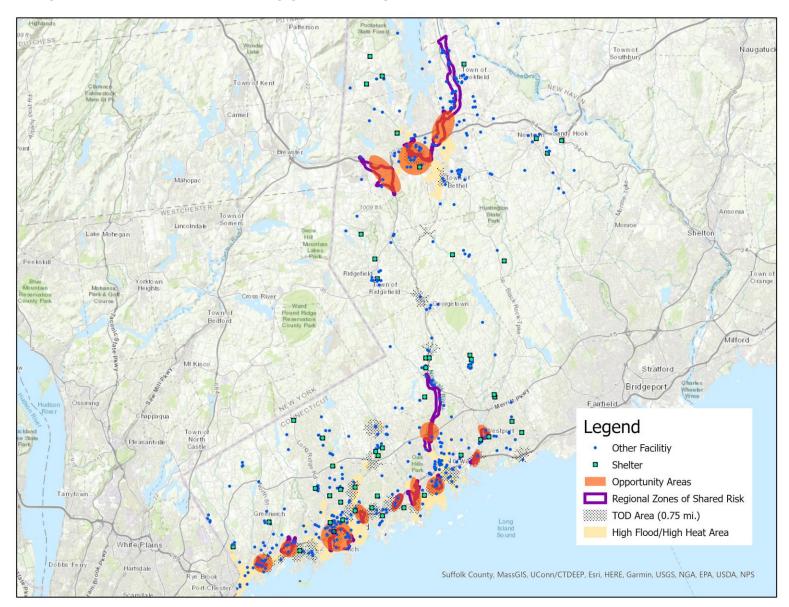
- Resilient Connecticut web site <u>https://resilientconnecticut.uconn.edu/</u>
- Climate Change Vulnerability Index (CCVI) <u>https://resilientconnecticut.uconn.edu/ccvi/</u>
- Resilient Connecticut Story Map
 https://mminc.maps.arcgis.com/apps/MapSeries/
 index.html?appid=c700755a764e421596f9fa3719
 ea5262&folderid=f47a498583604f3f9601ce1de6
 7f7407

JCONN STREET OF CONNECTICUT





Potential Regional Adaptation/Resilience Opportunity Areas



Potential Regional Adaptation/Resilience Opportunity Areas

Area #1 Location: Greenwich

Name: Cos Cob Tier 1

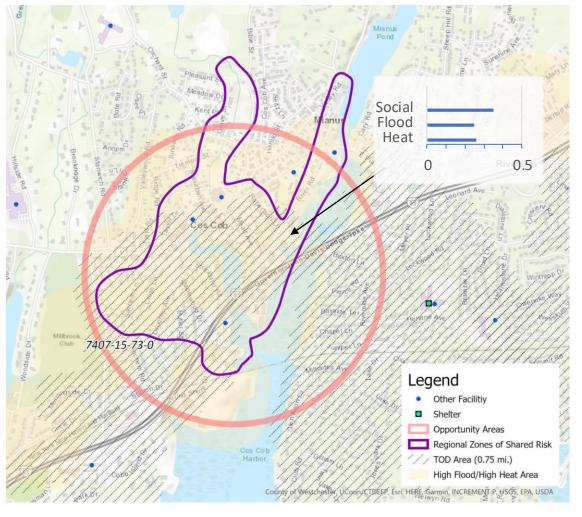
Considerations	Characteristics of Area
Flood Vulnerability	0.25
Heat Vulnerability	0.26
Social Vulnerability	0.35
Zone of Shared Risk	Mianus River: 7407-15-73-0
Regional Infrastructure Present	Electric substation, I-95, Amtrak/Metro- North
Area of Planned Development Present	Proposed Village District
Federal Opportunity Zone Present	N/A
Transit-Oriented Development Area	Cos Cob Station











UCONN UNIVERSITY OF CONNECTICUT



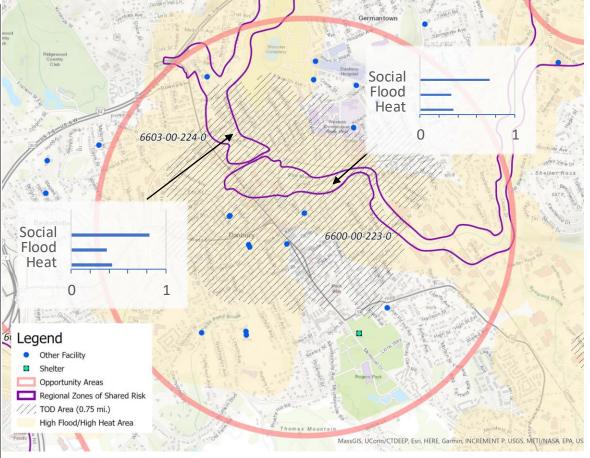


Potential Regional Adaptation/Resilience Opportunity Areas

Area #2 Location: Danbury

Name: Downtown Danbury Tier 1

Considerations	Characteristics of Area
Flood Vulnerability	0.33 to 0.38
Heat Vulnerability	0.35 to 0.43
Social Vulnerability	0.74 to 0.83
Zone of Shared Risk	Still River: 6603-00-224-0 & 6600-00-223-
Regional Infrastructure Present	I-84, Amtrak, Danbury Station,
Area of Planned Development Present	Downtown Revitalization Overlay Zone
Federal Opportunity Zone Present	"Main Street Redevelopment"
Transit-Oriented Development Area	Danbury Station



Potential Regional Adaptation/Resilience Opportunity Areas

Area #3 Location: Danbury

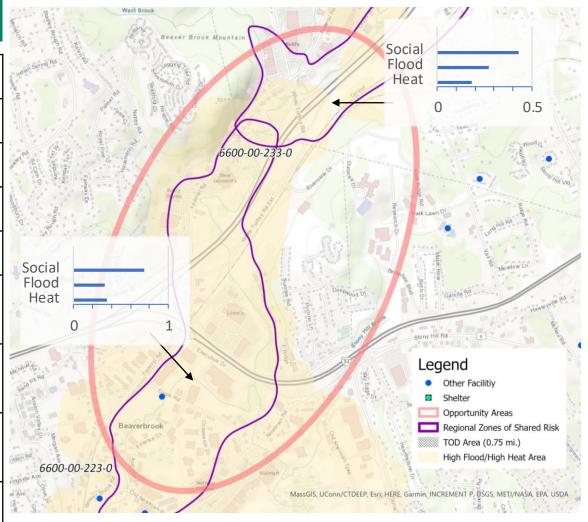
Name: Danbury Tier 2

Considerations	Characteristics of Area
Flood Vulnerability	0.27 to 0.33
Heat Vulnerability	0.18 to 0.35
Social Vulnerability	0.43 to 0.74
Zone of Shared Risk	Still River: 6600-00-223-0 & 6600-0-233-0
Regional Infrastructure Present	Electric substations, Metro-North, I-84, Route 7
Area of Planned Development Present	Development area in southern Brookfield at the northern extent of 6600-0-233-0
Federal Opportunity Zone Present	N/A
Transit-Oriented Development Area	N/A









Potential Regional Adaptation/Resilience Opportunity Areas

Area #4 Location: Danbury

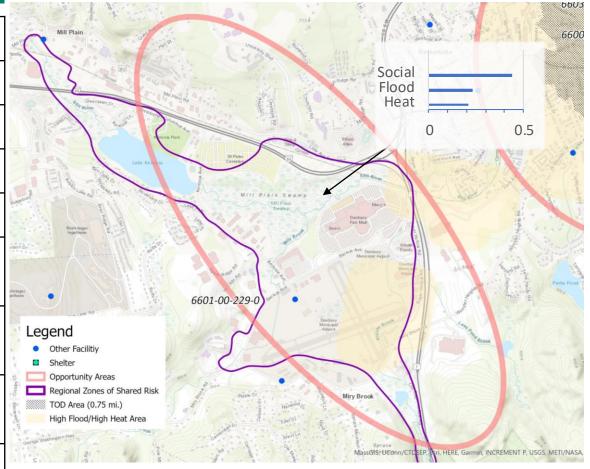
Name: Danbury Airport Tier 2

Considerations	Characteristics of Area
Flood Vulnerability	0.23
Heat Vulnerability	0.21
Social Vulnerability	0.44
Zone of Shared Risk	Still River: 6601-00-22-0
Regional Infrastructure Present	Airport, Danbury Mall, , Emergency Distribution Facility at Mall, I-84
Area of Planned Development Present	N/A
Federal Opportunity Zone Present	N/A
Transit-Oriented Development Area	N/A









Potential Regional Adaptation/Resilience Opportunity Areas

Area #5 Location: Darien

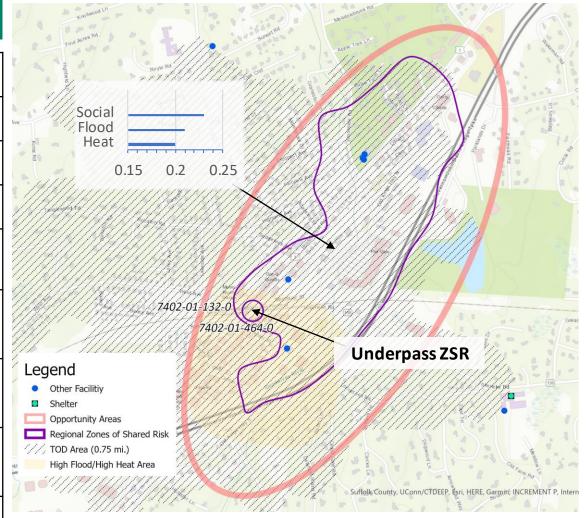
Name: Darien Tier 2

Considerations	Characteristics of Area
Flood Vulnerability	0.21
Heat Vulnerability	0.20
Social Vulnerability	0.23
Zone of Shared Risk	Darien River: 7402-01-132-0 & 702-01-464-0
Regional Infrastructure Present	Amtrak/Metro-North, I-95, Museum
Area of Planned Development Present	N/A
Federal Opportunity Zone Present	N/A
Transit-Oriented Development Area	Darien Station









Potential Regional Adaptation/Resilience Opportunity Areas

Area #6 Location: Stamford

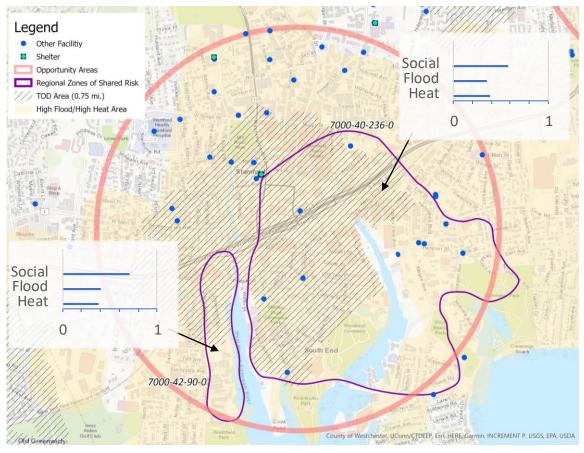
Name: Downtown Stamford Tier 1

Considerations	Characteristics of Area
Flood Vulnerability	0.35 to 0.40
Heat Vulnerability	0.38 to 0.39
Social Vulnerability	0.58 to 0.71
Zone of Shared Risk	Southwest Shoreline: 7000-42-90-0 & 7000-40-236-0
Regional Infrastructure Present	Substation, wastewater treatment plant, Amtrak/Metro-North, I-95
Area of Planned Development Present	Downtown & South End Redevelopment
Federal Opportunity Zone Present	Harbor Point, Transportation Center, Downtown
Transit-Oriented Development Area	Stamford Station









Potential Regional Adaptation/Resilience Opportunity Areas

Area #7 Location: Greenwich

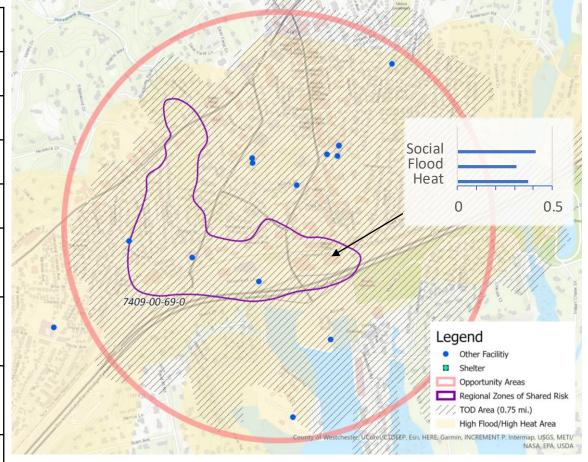
Name: Greenwich Tier 1

Considerations	Characteristics of Area
Flood Vulnerability	0.31
Heat Vulnerability	0.37
Social Vulnerability	0.41
Zone of Shared Risk	Southwest Shoreline: 7409-00-69-0
Regional Infrastructure Present	Substation, Amtrak/Metro-North, I-95
Area of Planned Development Present	Commercial development in Chickahominy area
Federal Opportunity Zone Present	N/A
Transit-Oriented Development Area	Greenwich Station









Potential Regional Adaptation/Resilience Opportunity Areas

Area #8 Location: Stamford & Darien

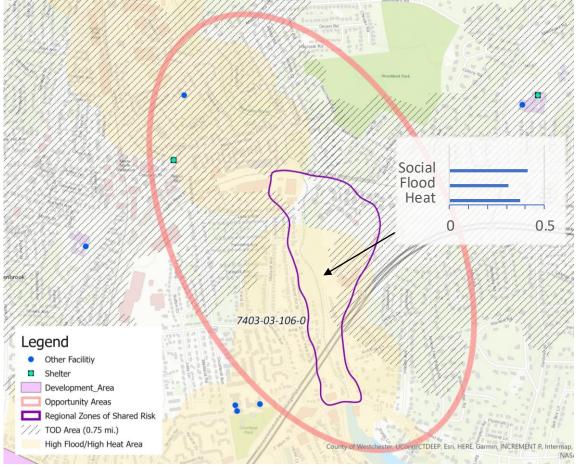
Name: Holly Pond Tier 2

Considerations	Characteristics of Area
Flood Vulnerability	0.31
Heat Vulnerability	0.37
Social Vulnerability	0.41
Zone of Shared Risk	Noroton River: 7403-03-106-0
Regional Infrastructure Present	Amtrak/Metro-North, I-95, transmission lines
Area of Planned Development Present	N/A
Federal Opportunity Zone Present	East Side of Stamford
Transit-Oriented Development Area	Glenbrook & Noroton Heights Stations









Potential Regional Adaptation/Resilience Opportunity Areas

Area #9 Location: Norwalk

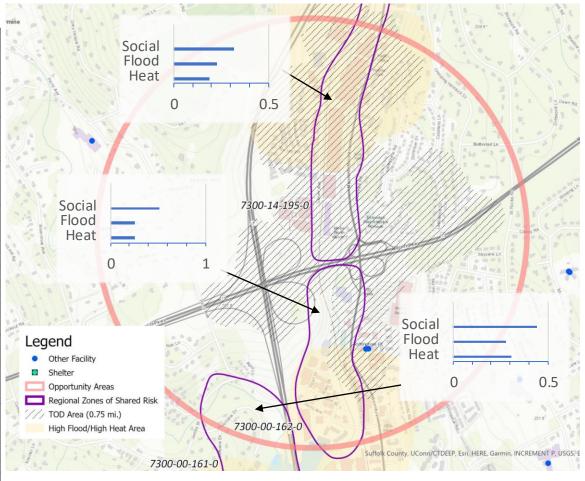
Name: Merritt 7 Tier 1

Considerations	Characteristics of Area
Flood Vulnerability	0.23 to 0.28
Heat Vulnerability	0.19 to 0.31
Social Vulnerability	0.32 to 0.51
Zone of Shared Risk	Norwalk River: 7300-14-195-0, 7300-00- 162-0 & 7300-00-161-0
Regional Infrastructure Present	Substations, Metro-North, Merritt Parkway, Route 7
Area of Planned Development Present	Mixed Use Centers
Federal Opportunity Zone Present	N/A
Transit-Oriented Development Area	Merritt 7 Station









Potential Regional Adaptation/Resilience Opportunity Areas

Area #10 Location: Norwalk & Darien

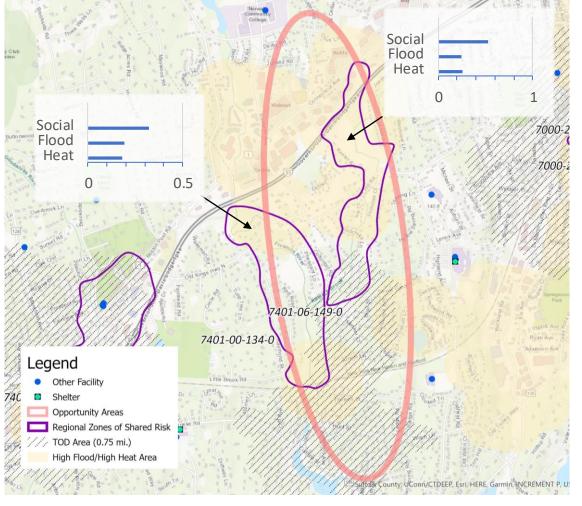
Name: Rowayton Tier 2

Considerations	Characteristics of Area
Flood Vulnerability	0.19 to 0.25
Heat Vulnerability	0.18 to 0.26
Social Vulnerability	0.32 to 0.53
Zone of Shared Risk	Fivemile River: 7401-00-134-0 & 7401-06- 149-0
Regional Infrastructure Present	Amtrak/Metro-North, I-95, transmission lines
Area of Planned Development Present	N/A
Federal Opportunity Zone Present	N/A
Transit-Oriented Development Area	Rowayton Station









Potential Regional Adaptation/Resilience Opportunity Areas

Area #11 Location: Westport

Name: Saugatuck Tier 2

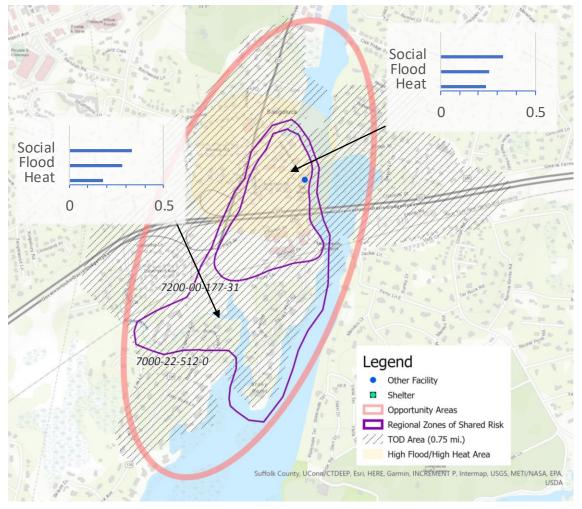
Considerations	Characteristics of Area
Flood Vulnerability	0.26 to 0.28
Heat Vulnerabil0ity	0.18 to 0.24
Social Vulnerability	0.33
Zone of Shared Risk	Saugatuck River: 7200-00-177-31 Southwest Shoreline: 7000-22-512-0
Regional Infrastructure Present	Amtrak/Metro-North, I-95, electric transmission
Area of Planned Development Present	N/A
Federal Opportunity Zone Present	N/A
Transit-Oriented Development Area	Saugatuck Station











Potential Regional Adaptation/Resilience Opportunity Areas

Area #12 Location: Norwalk

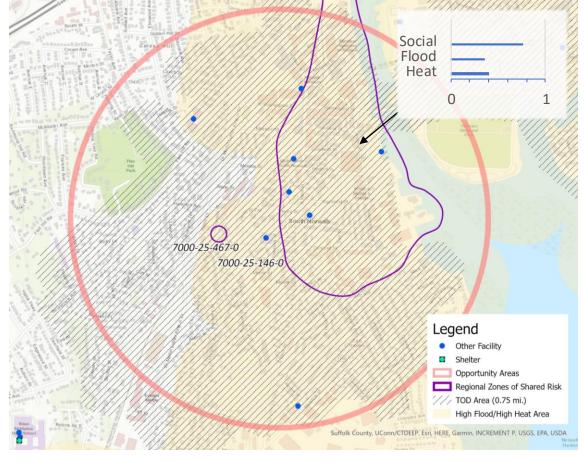
Name: South Norwalk Tier 1

Considerations	Characteristics of Area
Flood Vulnerability	0.36
Heat Vulnerabil0ity	0.40
Social Vulnerability	0.77
Zone of Shared Risk	Southwest Shoreline: 7000-25-146-0 & 7000-25-467-0
Regional Infrastructure Present	Amtrak/Metro-North, Law Enforcement, electric transmissions, museums
Area of Planned Development Present	Center and Village Mixed-Use
Federal Opportunity Zones Present	Harbourside South Norwalk, South Norwalk Metro, and 64 South Main Street
Transit-Oriented Development Area	South Norwalk Station









Potential Regional Adaptation/Resilience Opportunity Areas

Area #13 Location: Westport

Name: Westport Tier 2

Considerations	Characteristics of Area
Flood Vulnerability	0.25
Heat Vulnerabil0ity	0.18
Social Vulnerability	0.28
Zone of Shared Risk	Saugatuck River: 7200-00-174-0
Regional Infrastructure Present	Law enforcement, museums, commerce of regional interest
Area of Planned Development Present	Village District
Federal Opportunity Zone Present	N/A
Transit-Oriented Development Area	N/A







