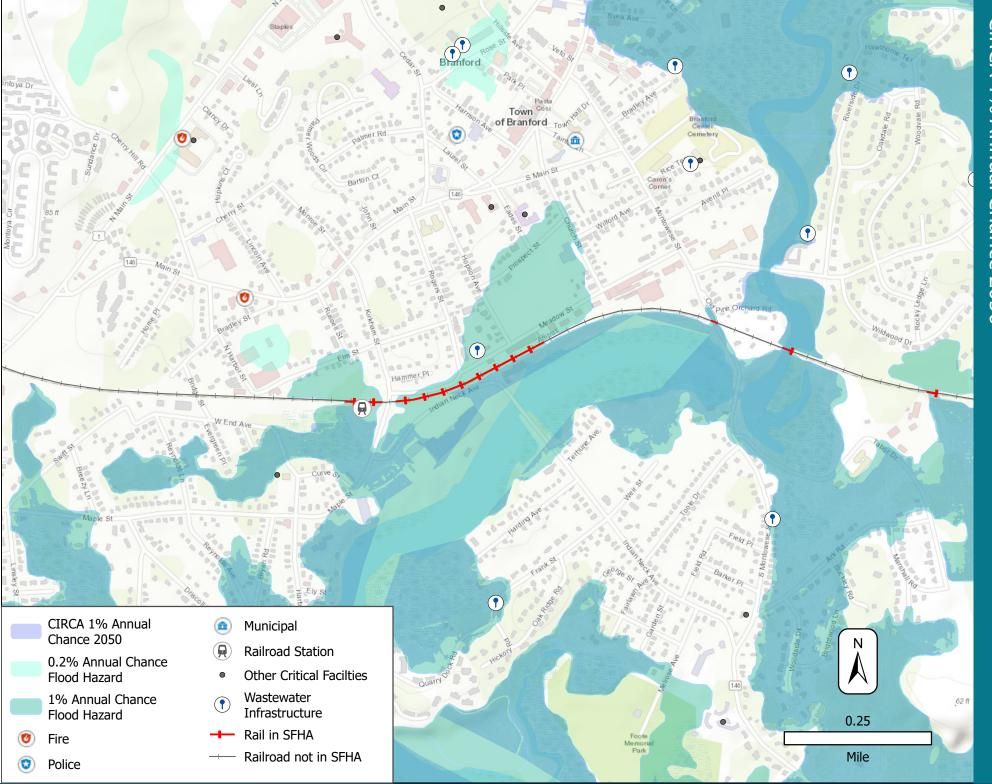


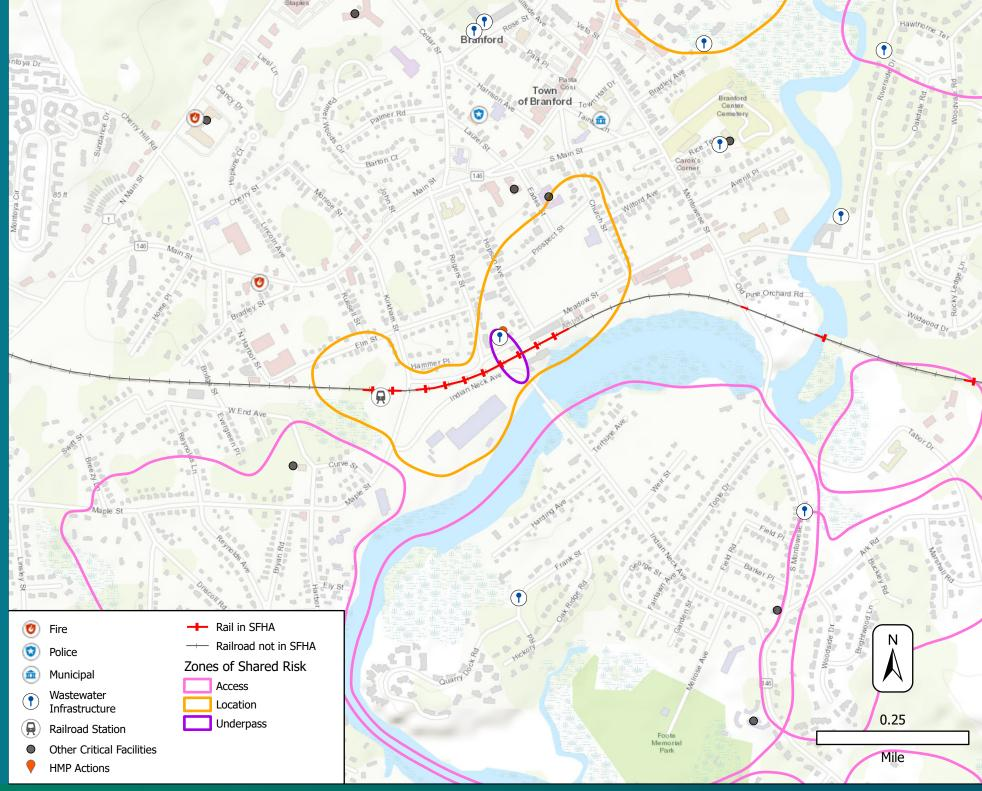
Esri, HERE, Garmin, SafeGraph, GeoTechnologies, Inc., METI/NASA, USGS, EPA, NPS, US Census Bureau, USDA, Esri, HERE, Garmin, GeoTechnologies, Inc., Suffolk County, MassGIS, UConn/CTDEEP, Esri, HERE, Garmin, GeoTechnologies, Inc., METI/NASA, EPA, USDA, State of Connecticut, Maxar

## FEMA Flood Zones & CIRCA 1% Annual Chance 2050





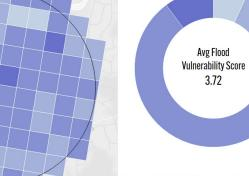
## Zones of Shared Risk




BRANF(

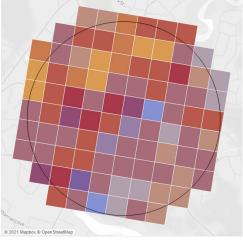
## Branford

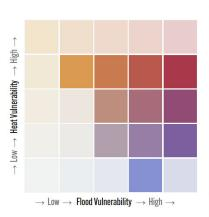








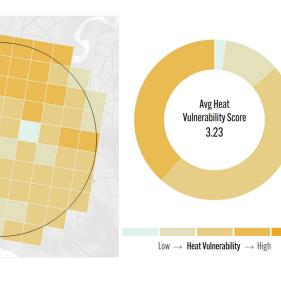


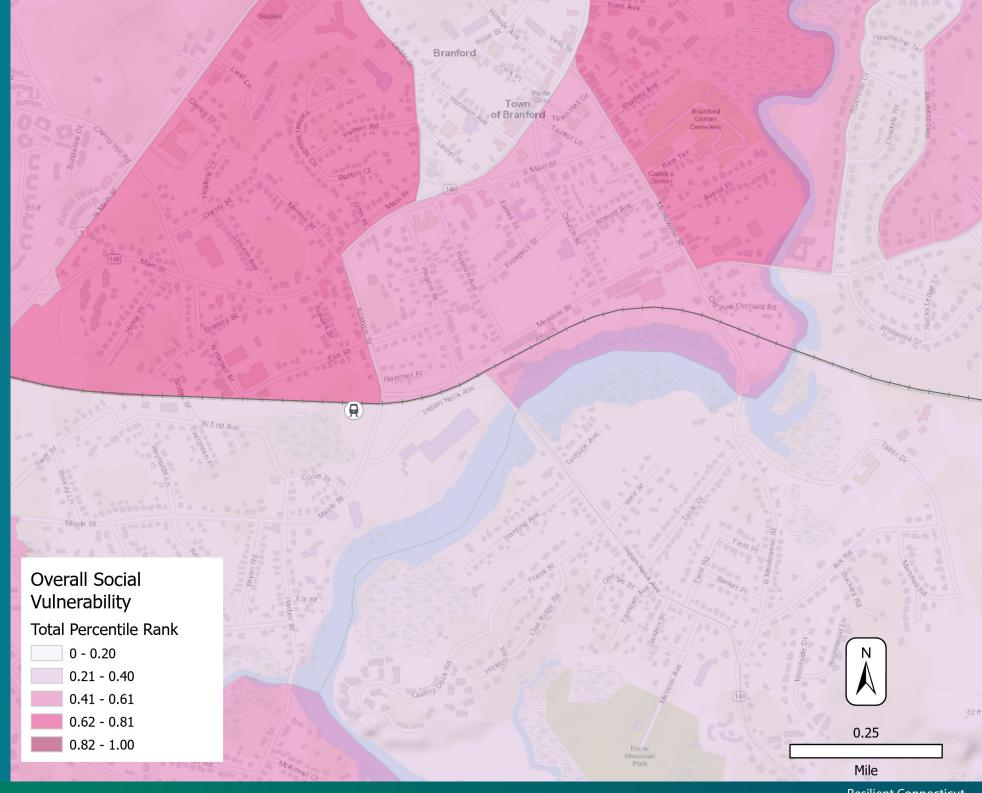


## © 2021 Mapbox © OpenStreetMap Heat Vulnerability

© 2021 Mapbox © OpenStreetMap

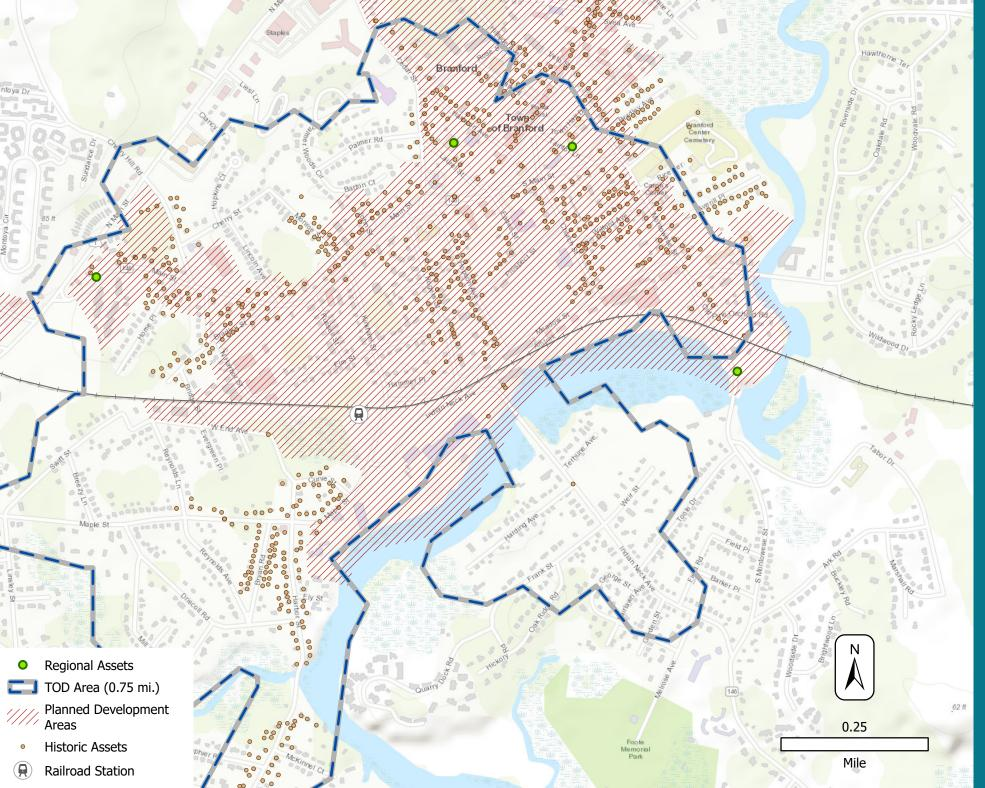
**Flood Vulnerability** 

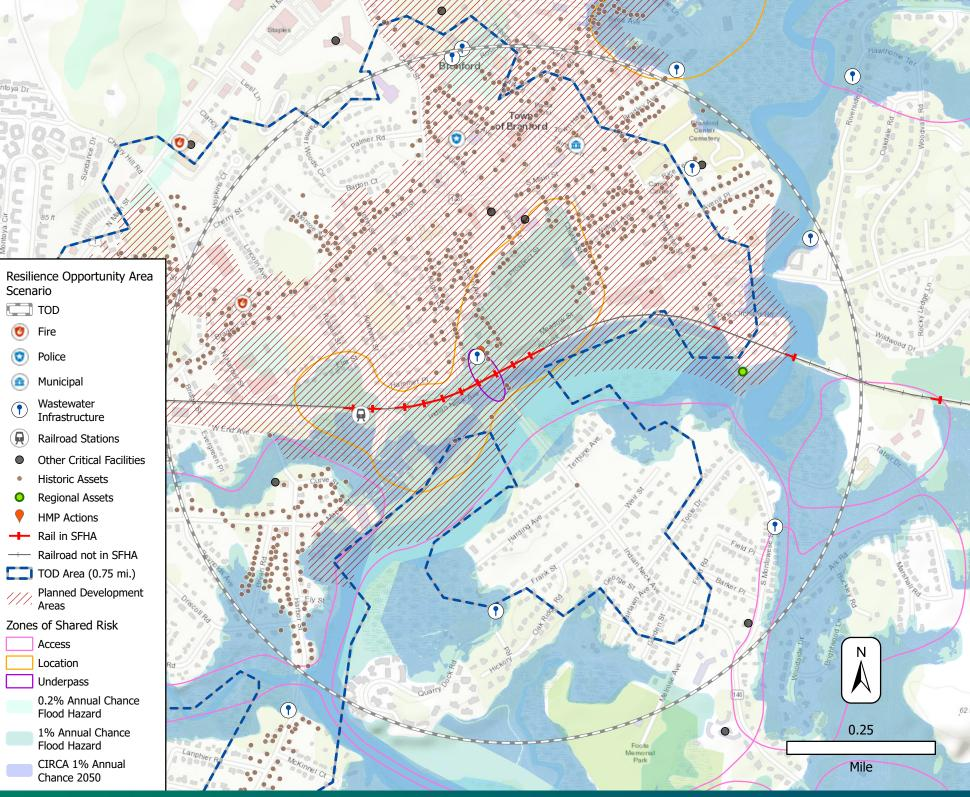




BRANFOR







BRAN